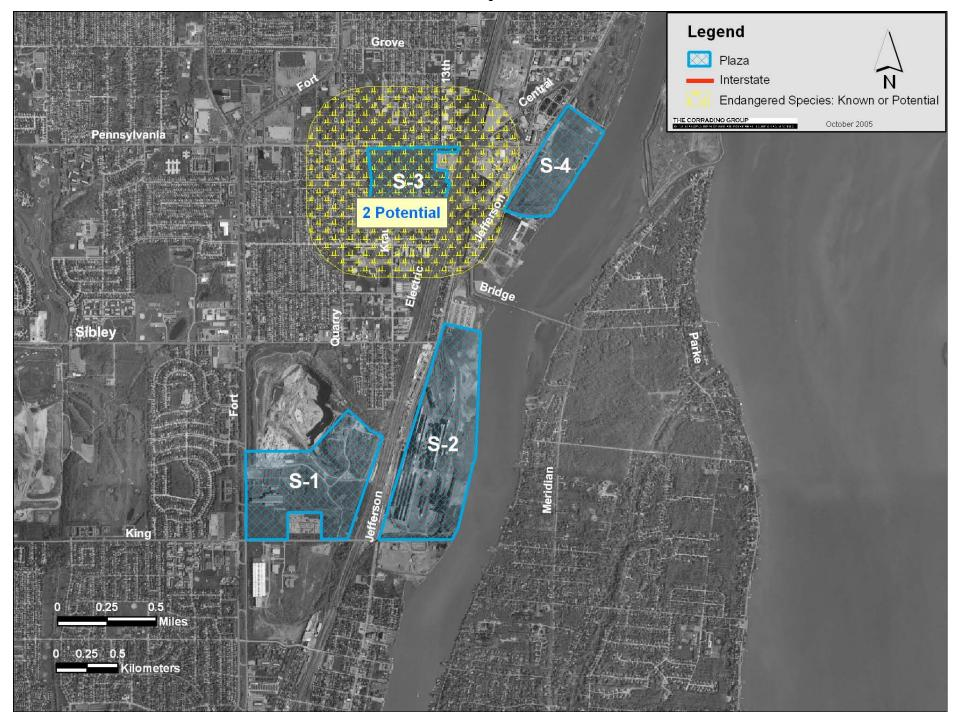
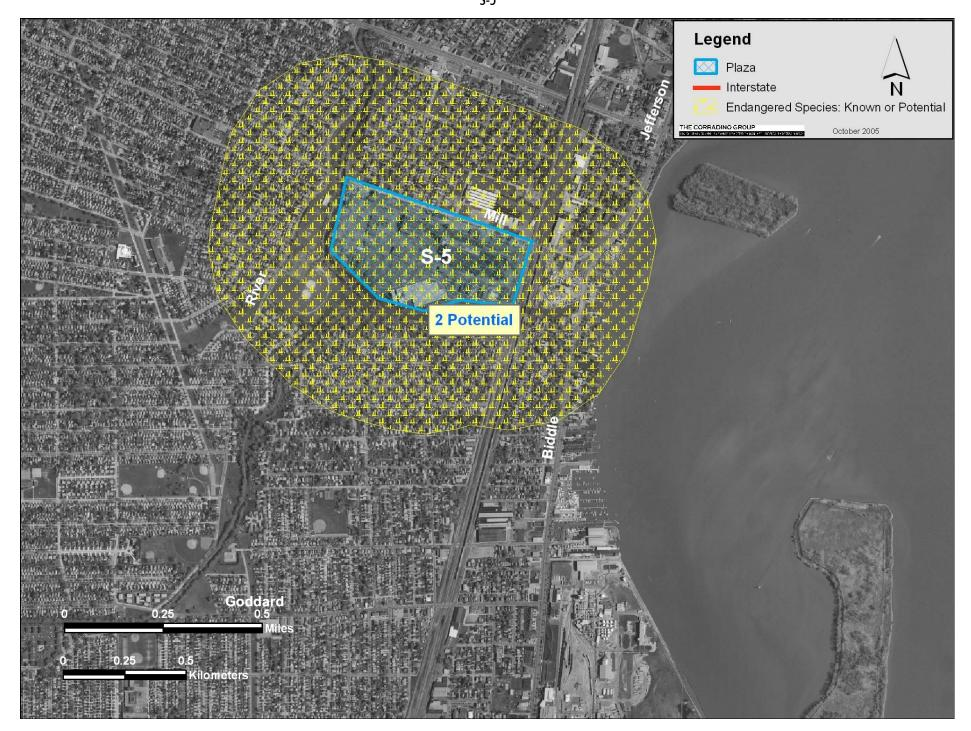
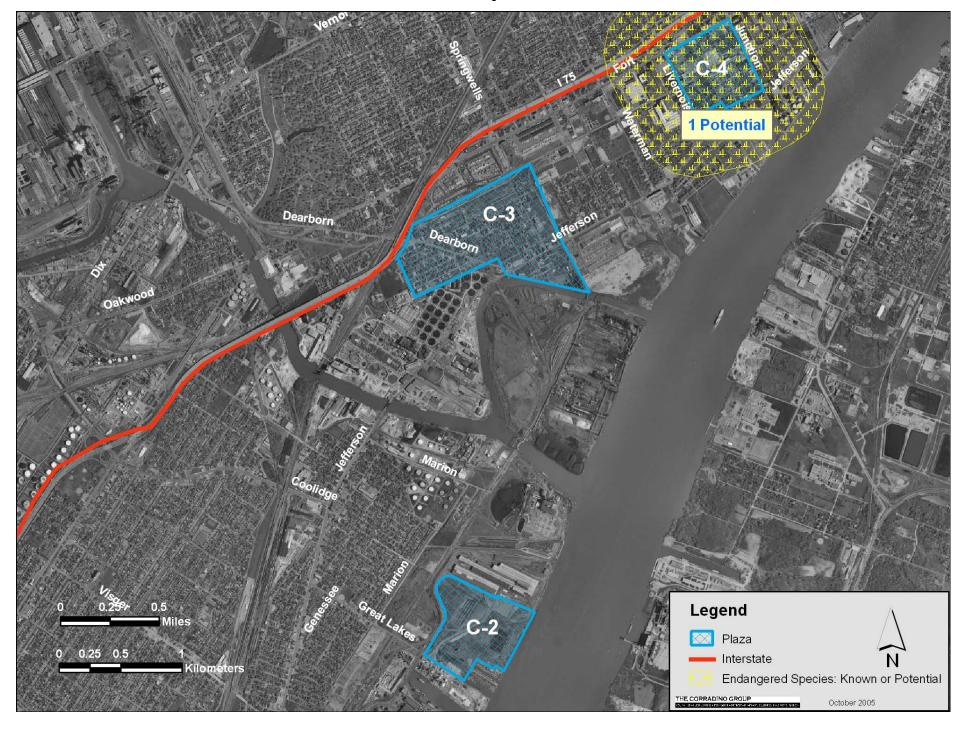


Endangered Species S-1 through S-4

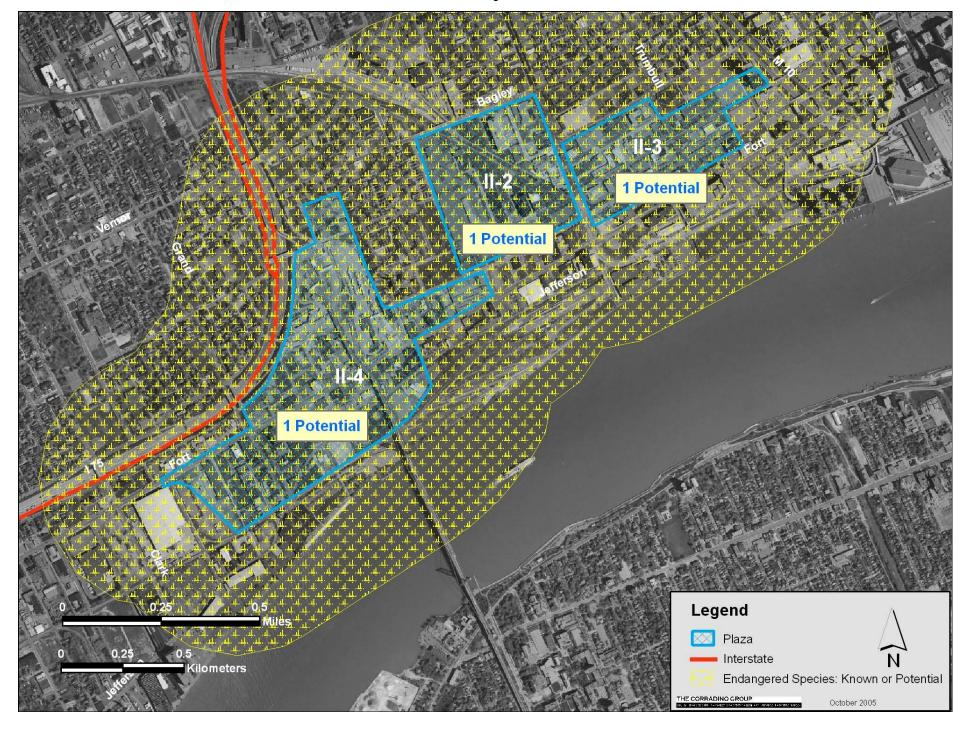


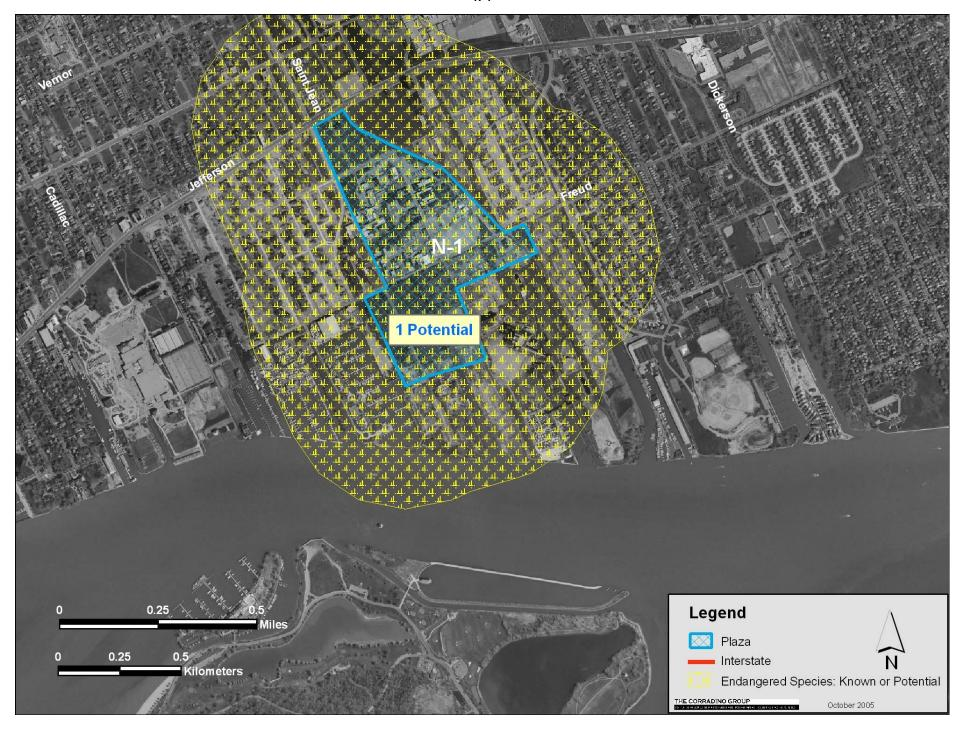


Endangered Species C-2 through C-4



Endangered Species II-2 through II-4






#### Legend

| Legend   |
|--|
| Known to occur within/near route/interchange     |
| Some potential to occur within route/interchange |
| Not expected to occur within route/interchange   |

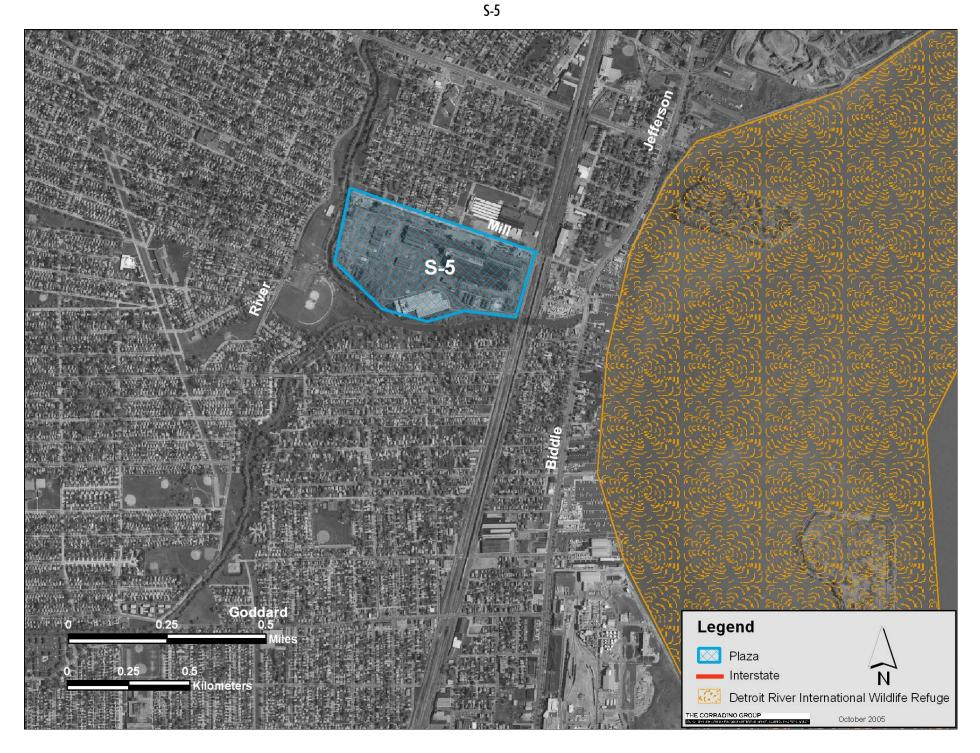
| Out of the North      |                        | 1                  | Federal | State  | Element  | _    |       | 0       |
|-----------------------|------------------------|--------------------|---------|--------|----------|------|-------|---------|
| Scientific Name       | Common Name            | Last Observed Date | Status  | Status | Category | Town | Range | Section |
| Plaza S3              |                        |                    |         |        |          |      |       |         |
|                       | Indiana Bat or Indiana |                    |         |        |          |      |       |         |
| Myotis sodalis        | Myotis                 | 1865               | LE      | E      | Animal   | 04S  | 11E   | 17      |
| Elaphe vulpina gloydi | Eastern Fox Snake      | 1994               |         | T      | Animal   | 04S  | 11E   | 28      |
| Plaza S5              |                        |                    |         |        |          |      |       |         |
|                       | Indiana Bat or Indiana |                    |         |        |          |      |       |         |
| Myotis sodalis        | Myotis                 | 1865               | LE      | E      | Animal   | 04S  | 11E   | 17      |
| Elaphe vulpina gloydi | Eastern Fox Snake      | 1994               |         | Т      | Animal   | 04S  | 11E   | 28      |
| Plaza C4              |                        |                    |         |        |          |      |       |         |
| Falco peregrinus      | Peregrine Falcon       | 2004-03-10         | PS:LE   | Е      | Animal   | 02S  | 11E   | 35      |
| Plaza II2             |                        |                    |         |        |          |      |       |         |
| Falco peregrinus      | Peregrine Falcon       | 2004-03-10         | PS:LE   | Е      | Animal   | 02S  | 11E   | 35      |
| Plaza II3             |                        |                    |         |        |          |      |       |         |
| Falco peregrinus      | Peregrine Falcon       | 2004-03-10         | PS:LE   | Е      | Animal   | 02S  | 11E   | 35      |
| Plaza II4             |                        |                    |         |        |          |      |       |         |
| Falco peregrinus      | Peregrine Falcon       | 2004-03-10         | PS:LE   | Е      | Animal   | 02S  | 11E   | 35      |
| Plaza N1              |                        |                    |         |        |          |      |       |         |
| Falco peregrinus      | Peregrine Falcon       | 2004-03-10         | PS:LE   | E      | Animal   | 02S  | 12E   | 2       |

<sup>\*</sup> Data from Michigan Natural Features database for the Detroit, Dearborn, and Wyandotte Quads. The list above excludes listed fish and mussel species.

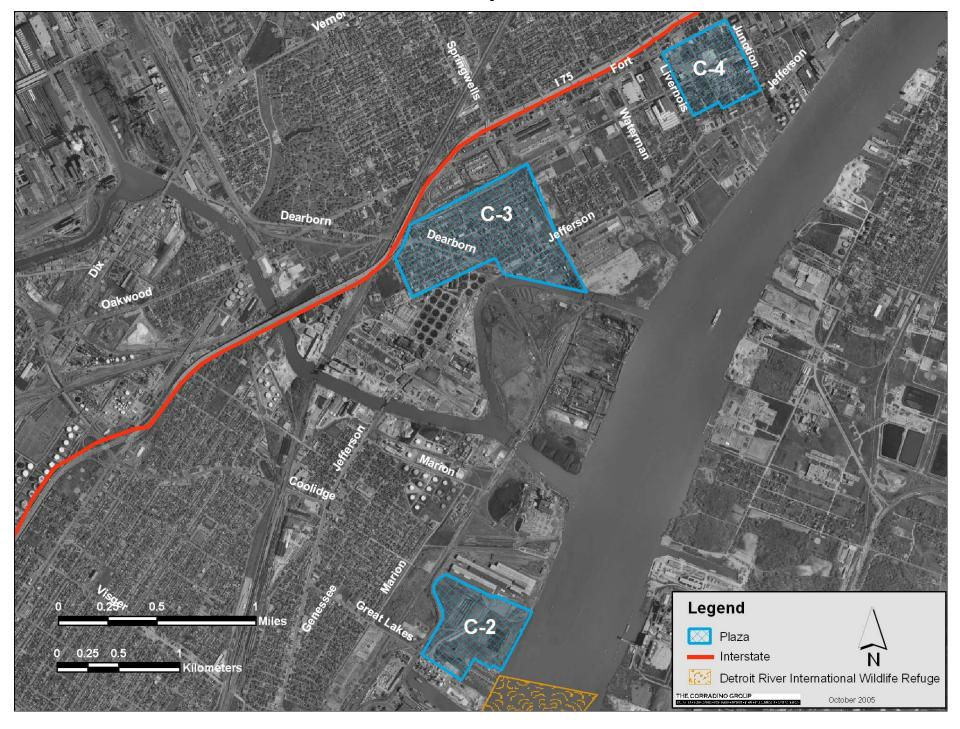


Detroit River International Wildlife Refuge S-1 through S-4

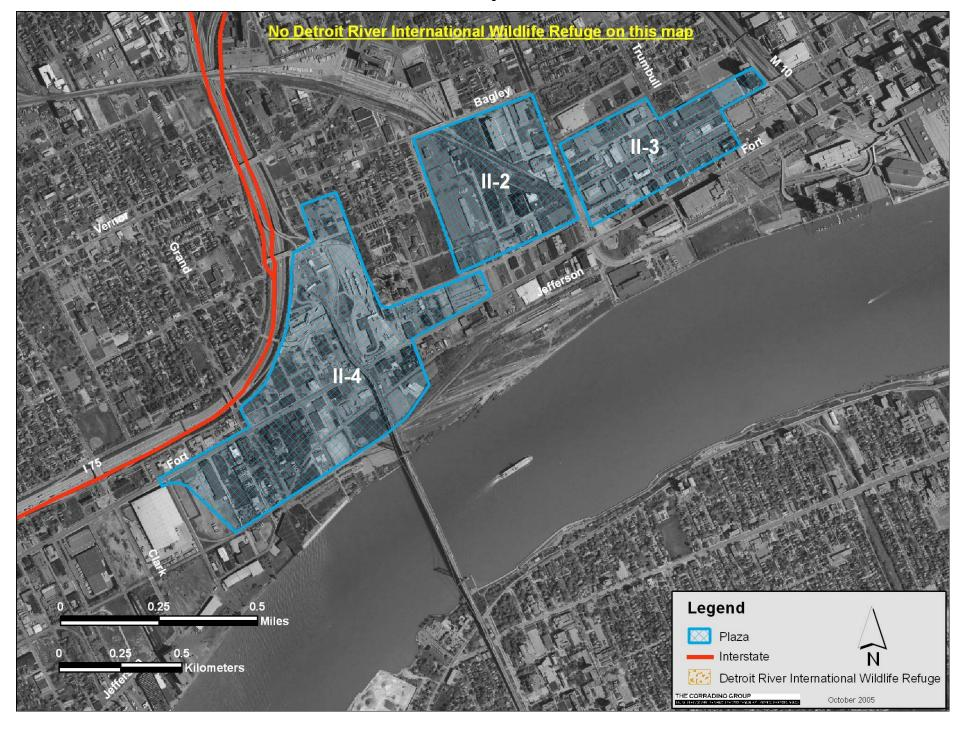


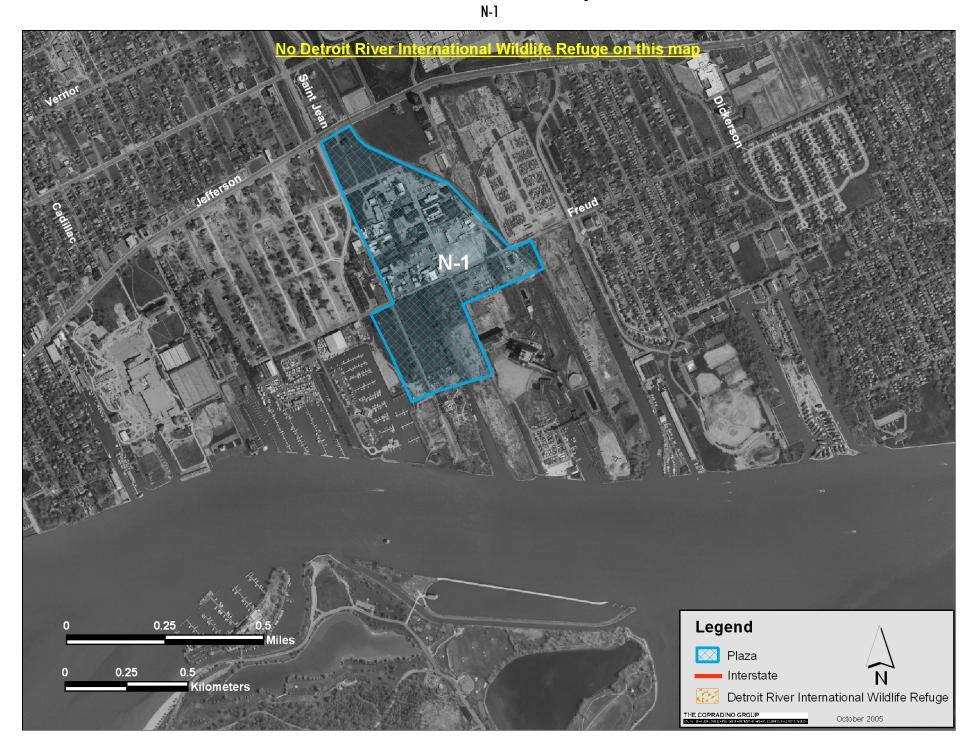



Detroit River International Wildlife Refuge C-2 through C-4



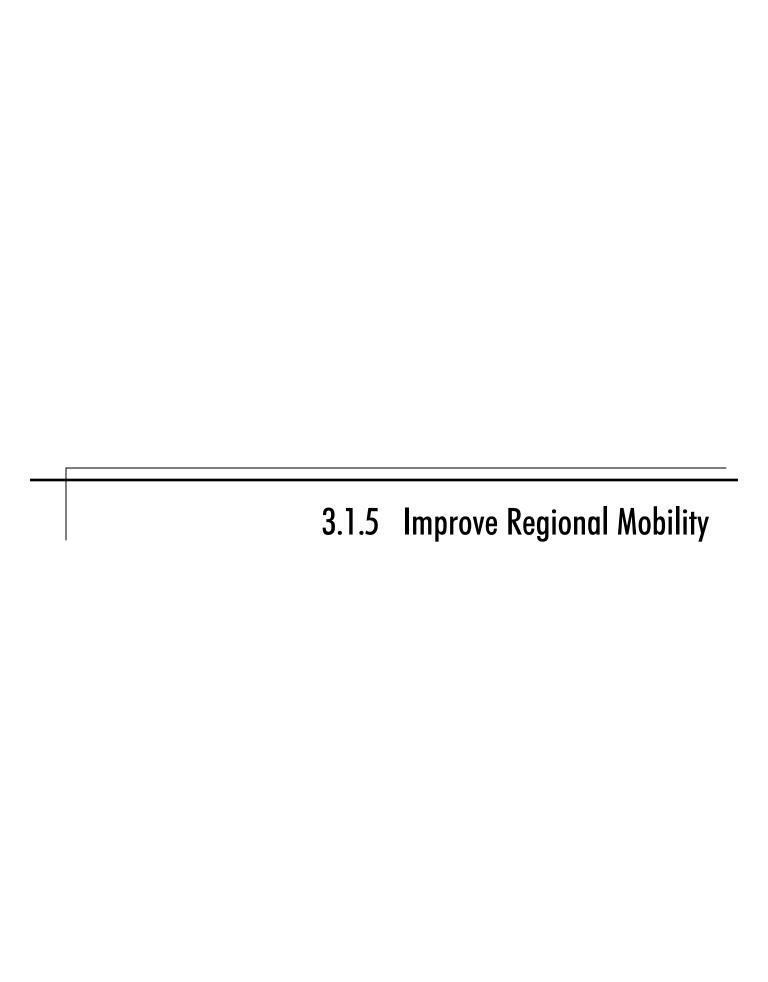
Detroit River International Wildlife Refuge II-2 through II-4

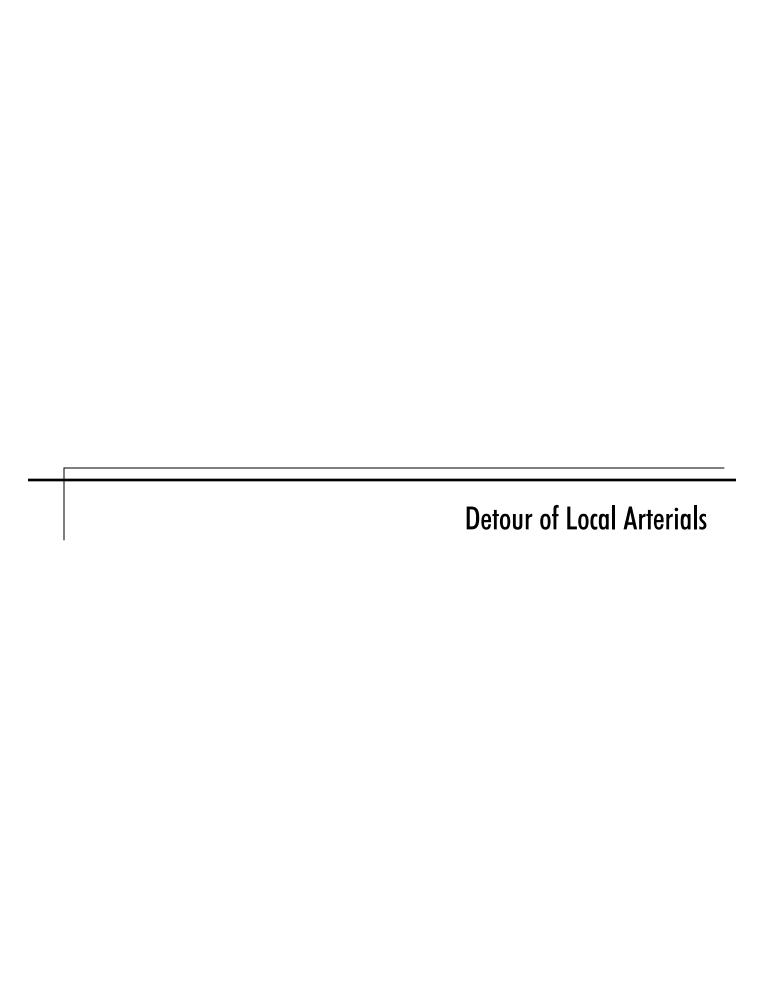




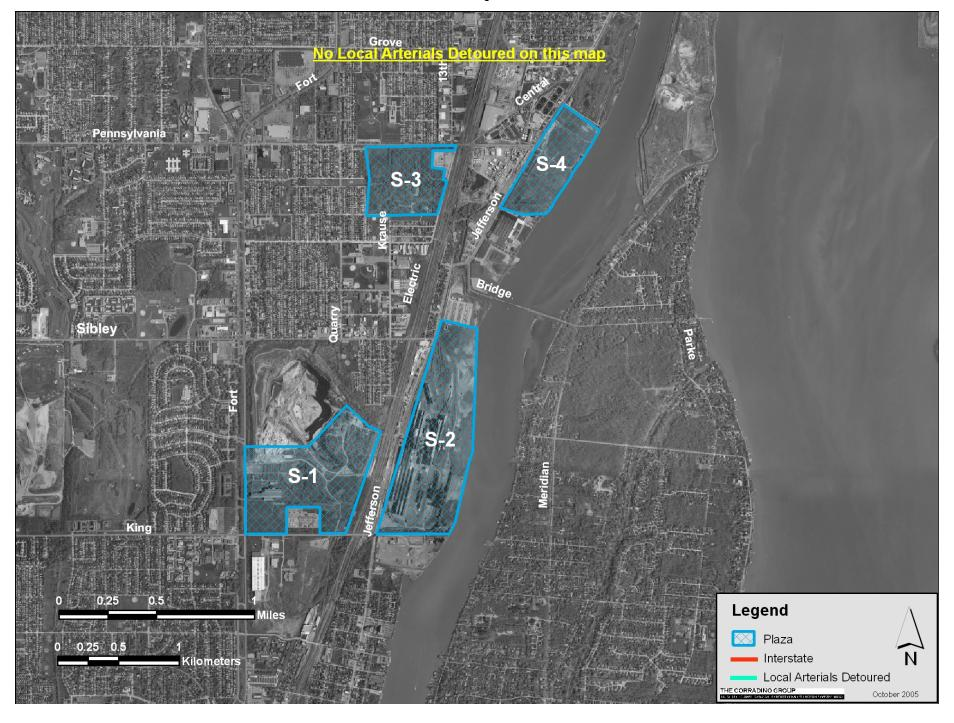


# Plaza Sites will have No Impact on Farmland



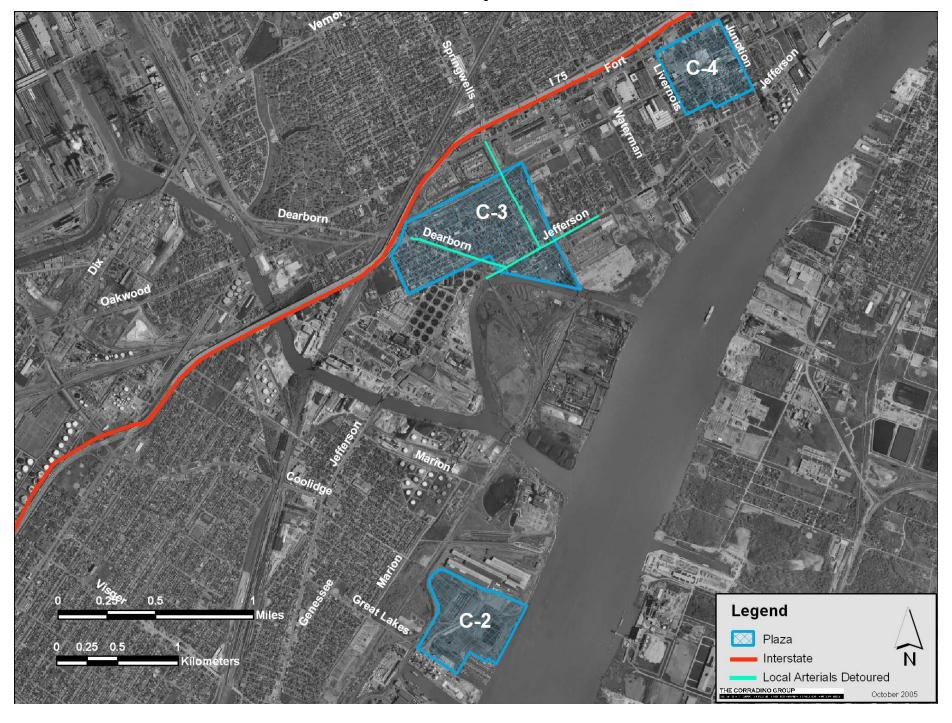


Detour of Local Arterials S-1 through S-4



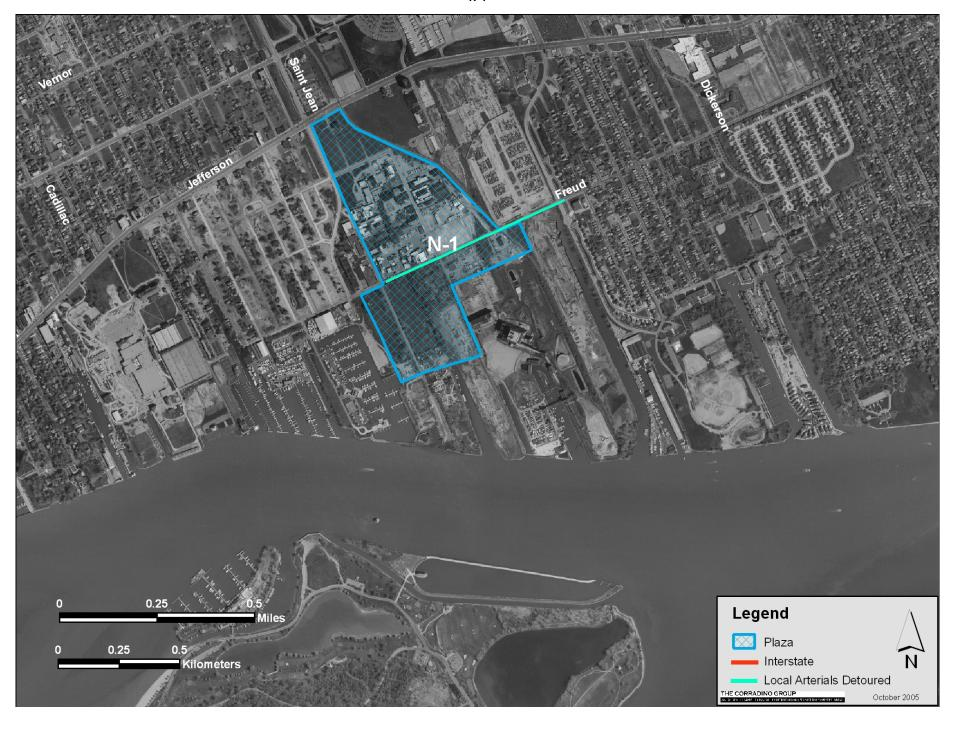


Detour of Local Arterials C-2 through C-4



Detour of Local Arterials II-2 through II-4

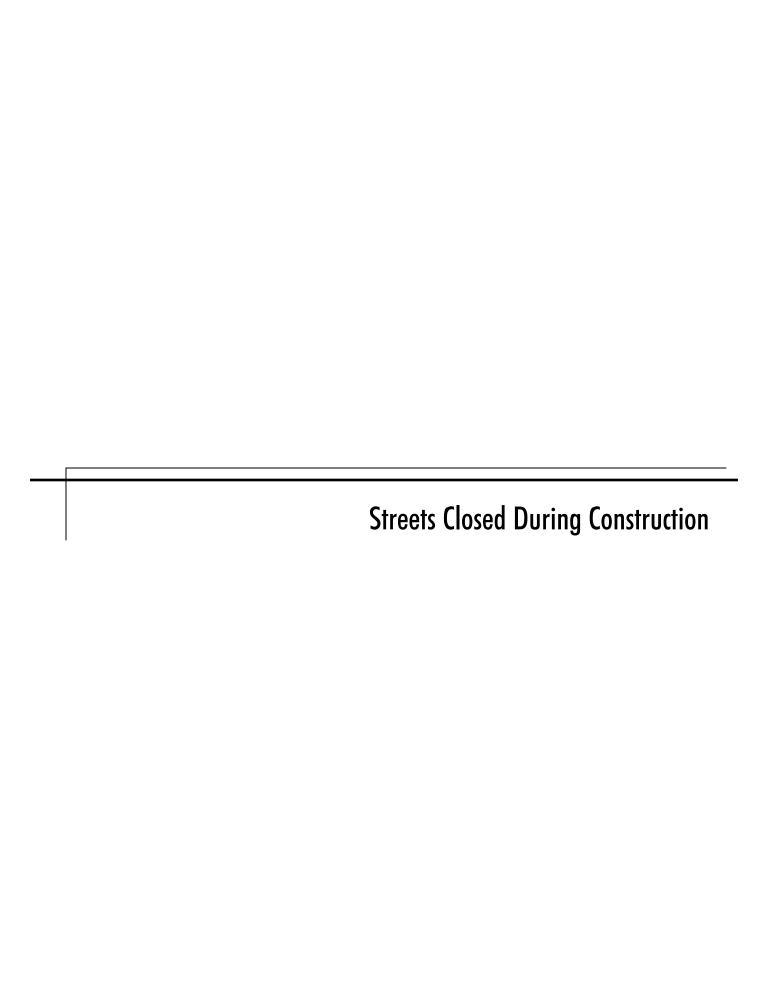




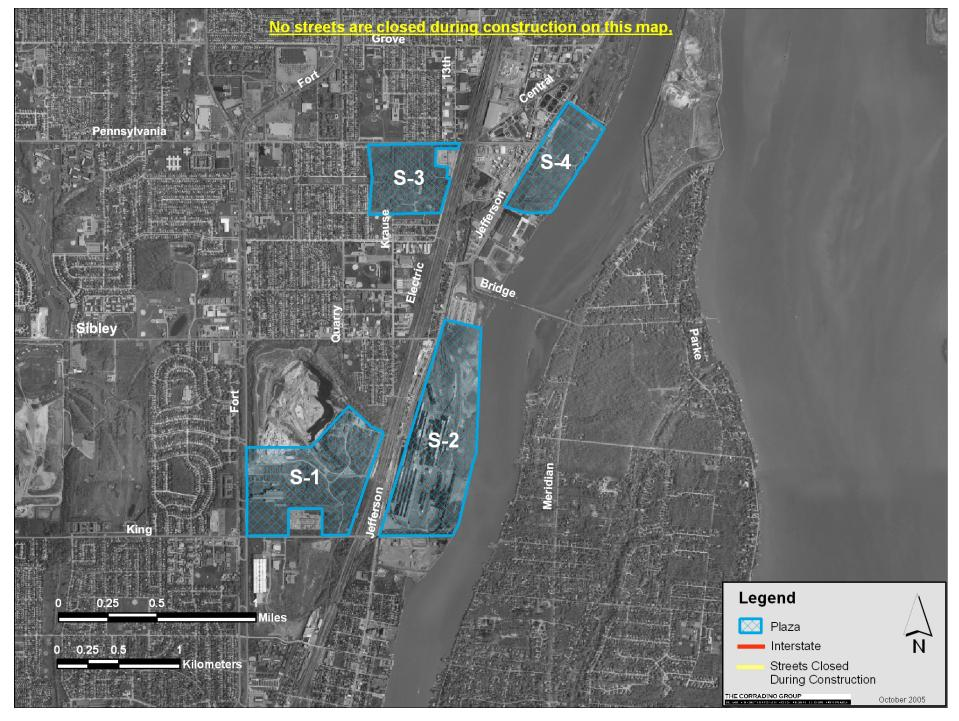


## No graphics were developed for this evaluation factor

## 3.1.7 Assess How the Project Can Be Built (Constructability)

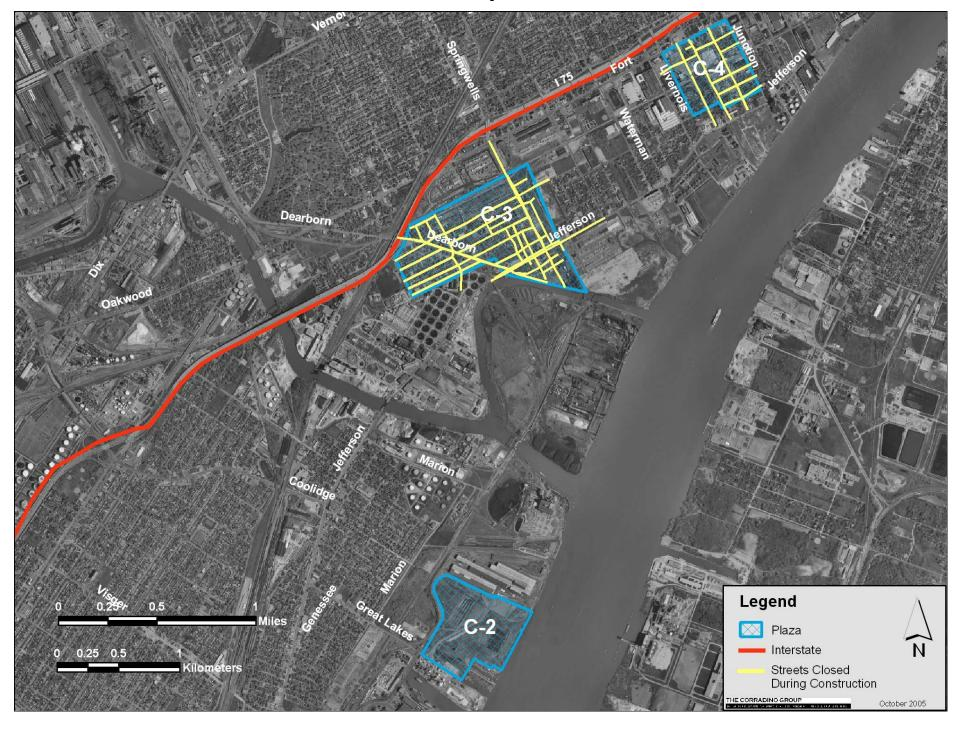


### Streets Closed During Construction S-1 through S-4

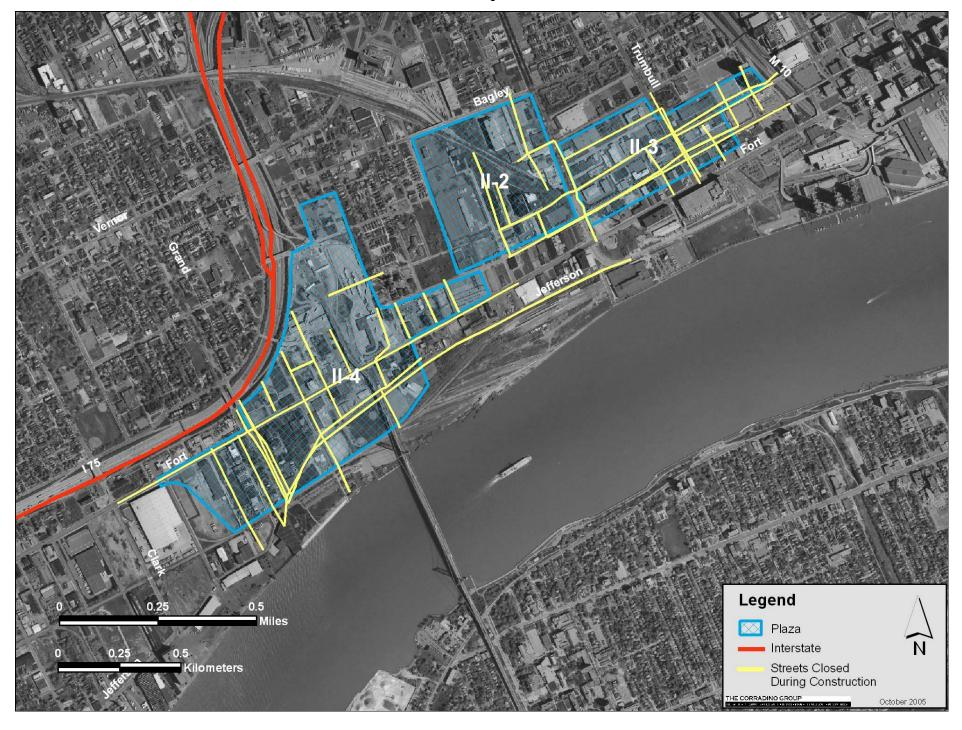


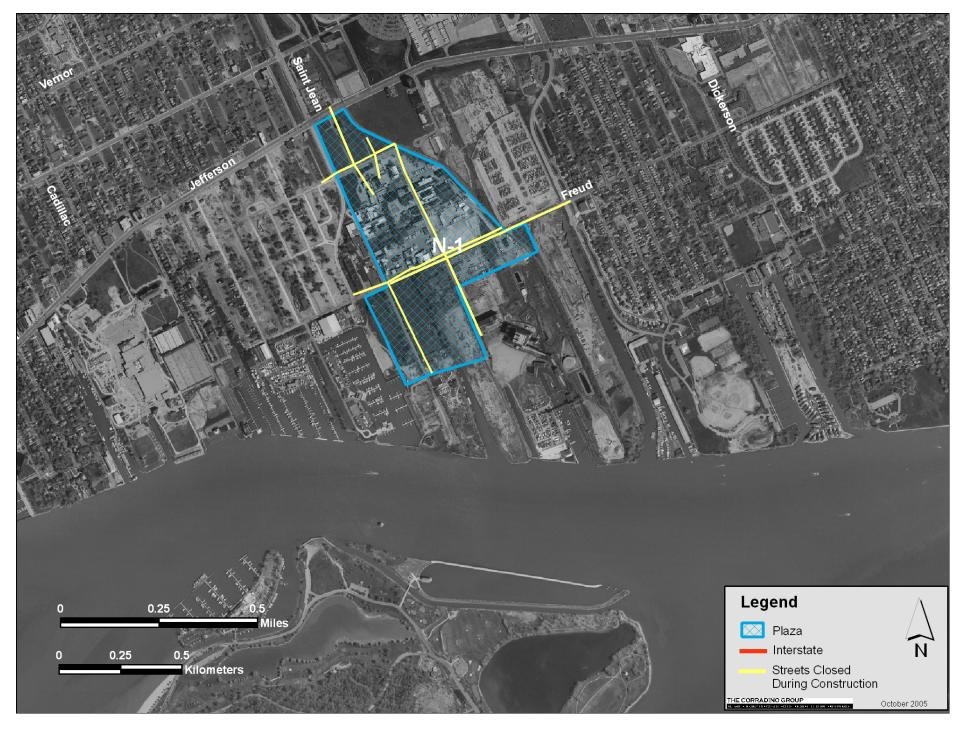


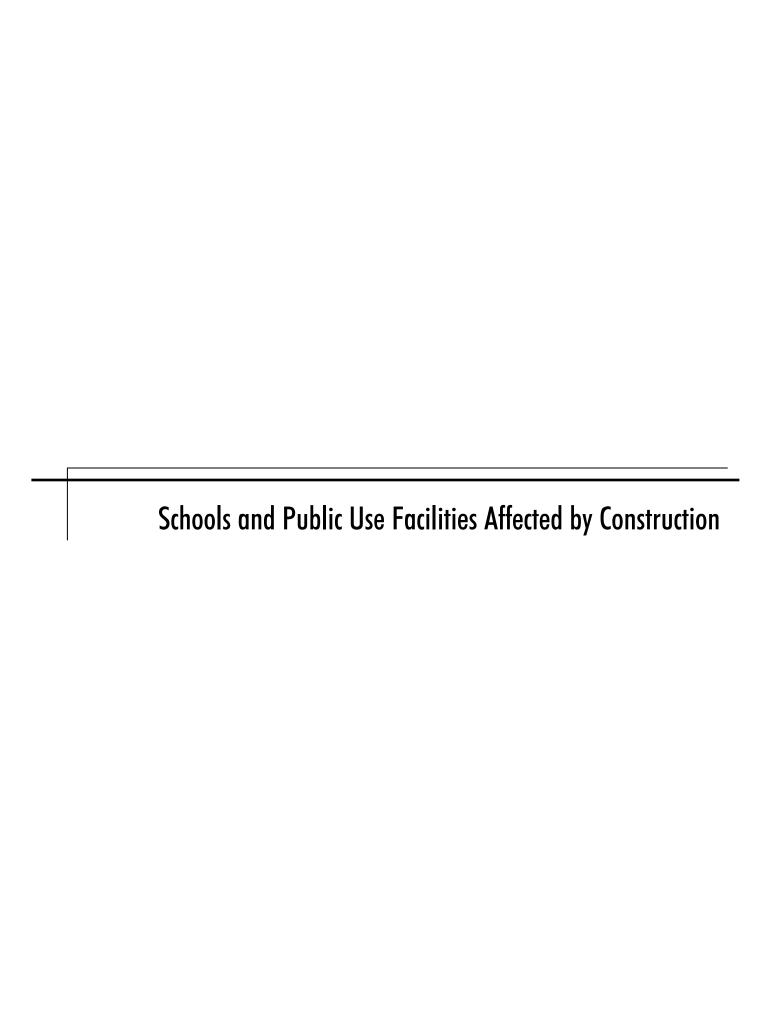
Streets Closed During Construction C-2 through C-4



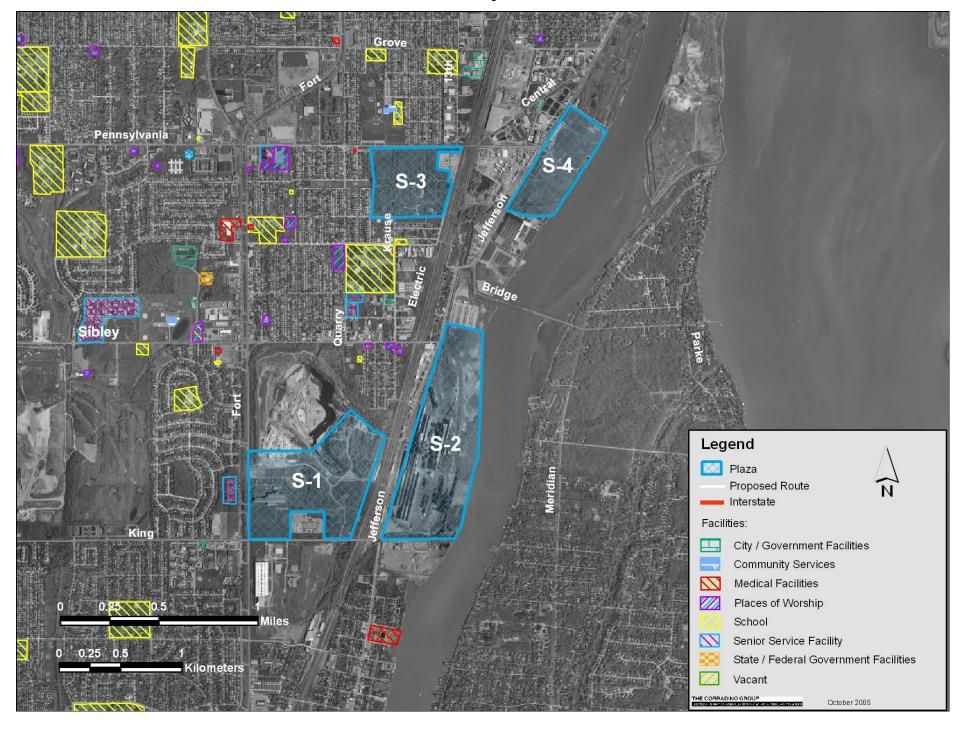
Streets Closed During Construction II-2 through II-4

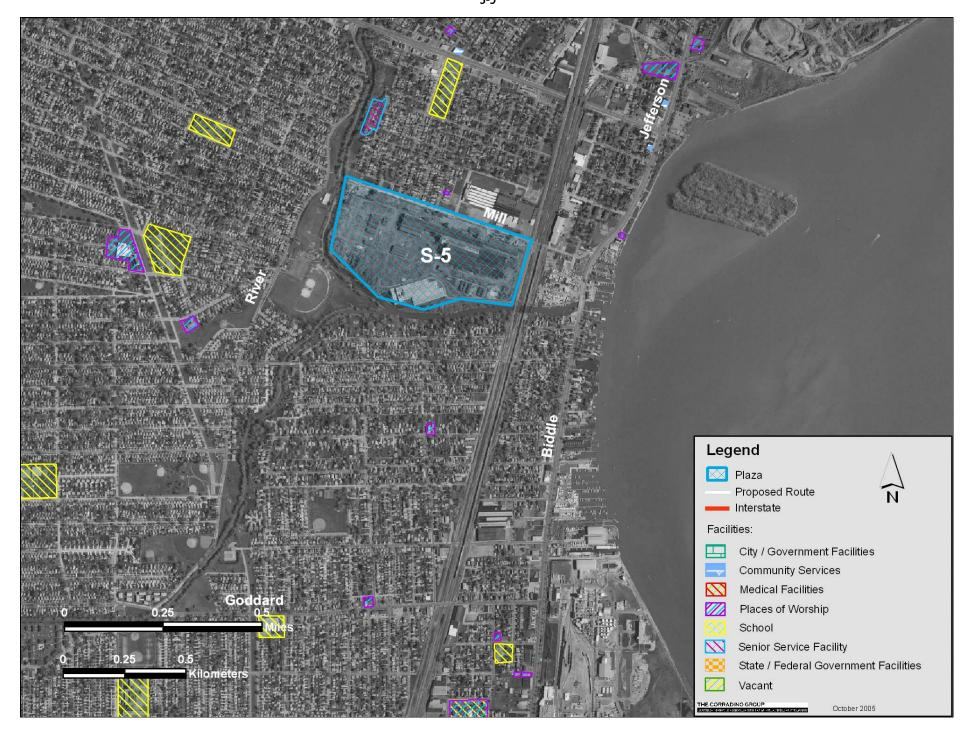




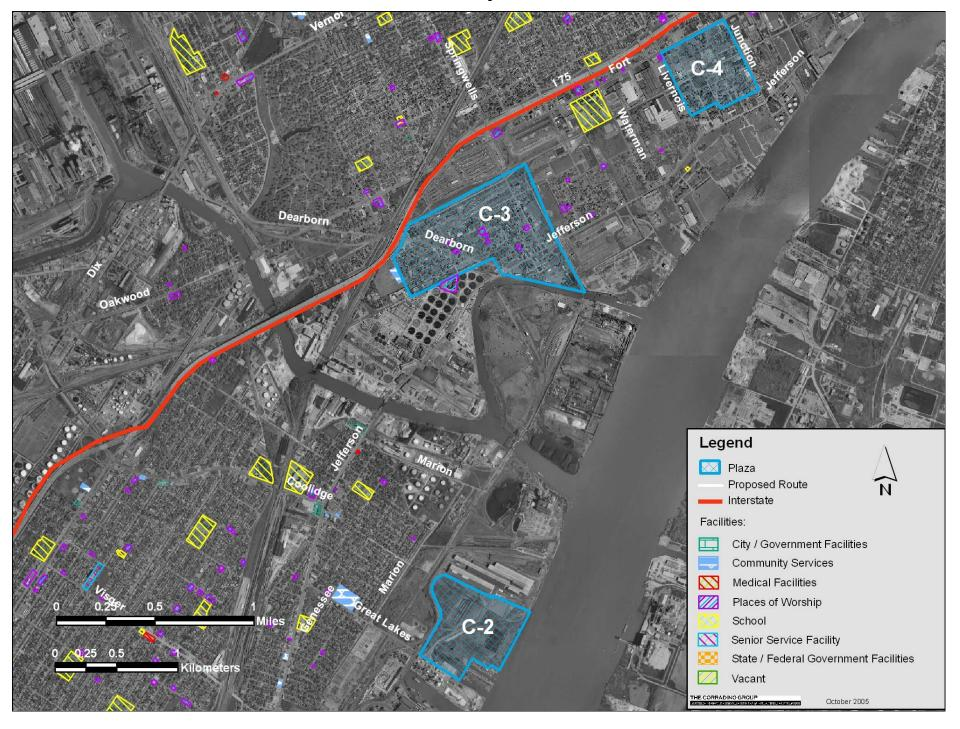


#### Schools and Public Use Facilities Affected by Construction S-1 through S-4

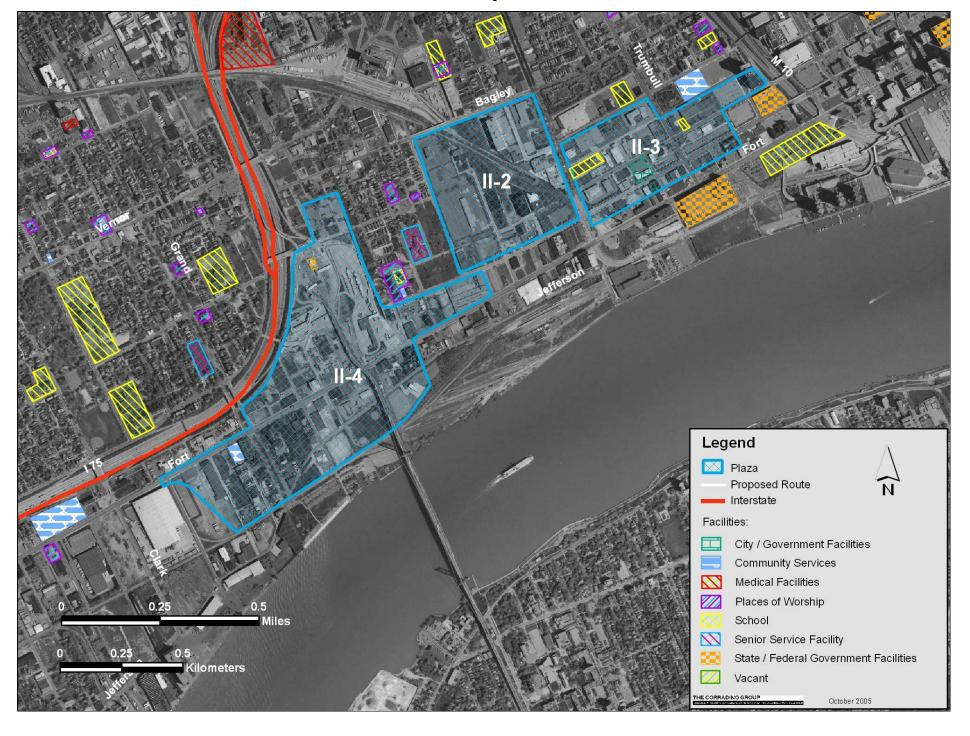


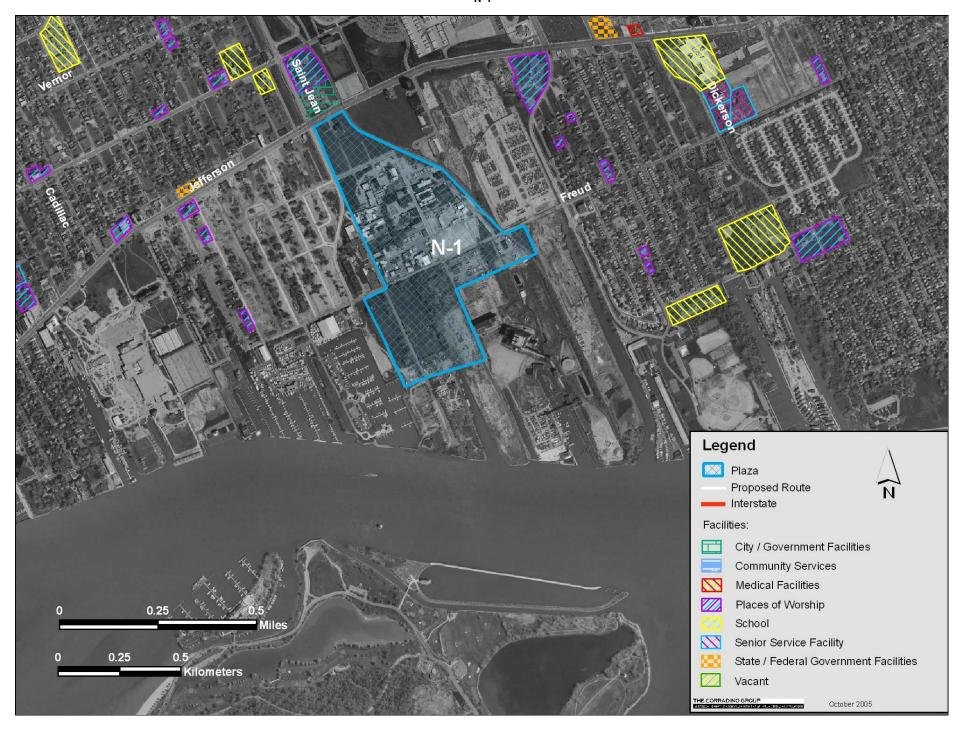


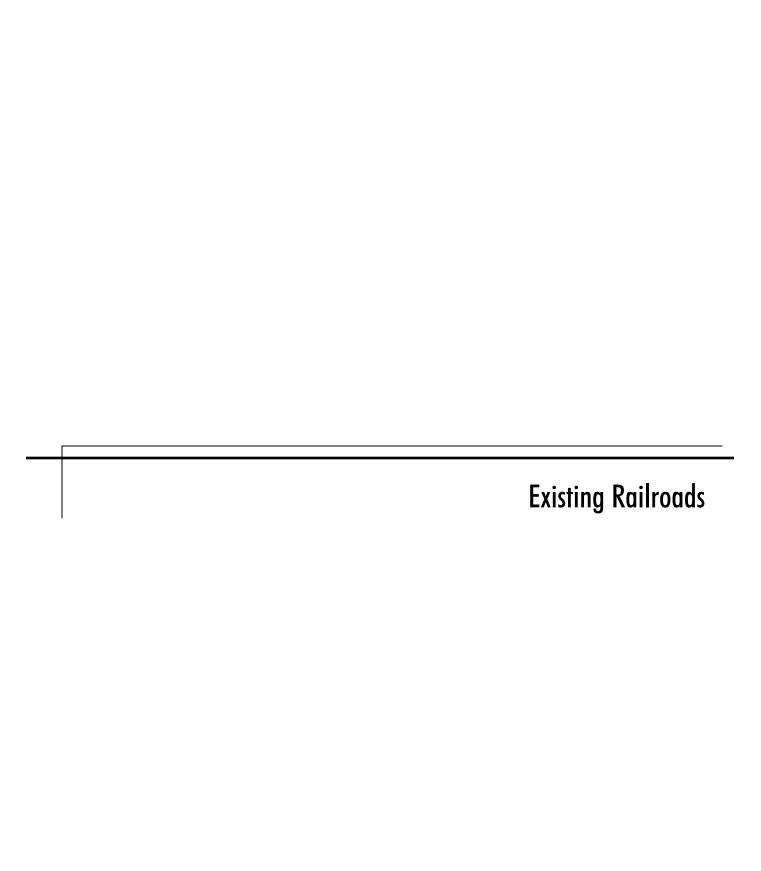
#### Schools and Public Use Facilities Affected by Construction C-2 through C-4



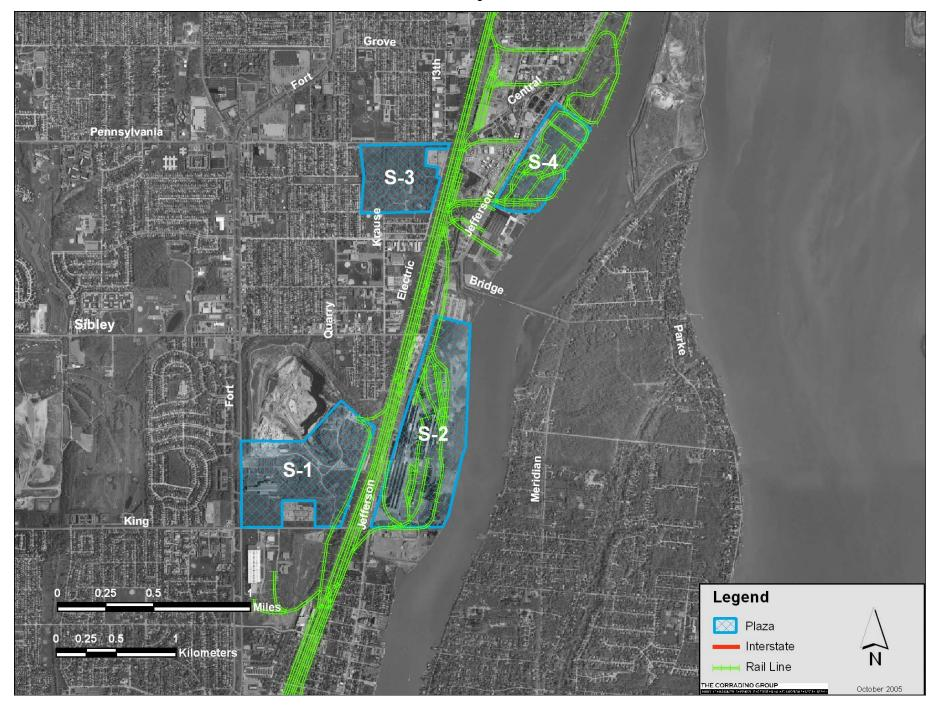
### Schools and Public Use Facilities Affected by Construction II-2 through II-4

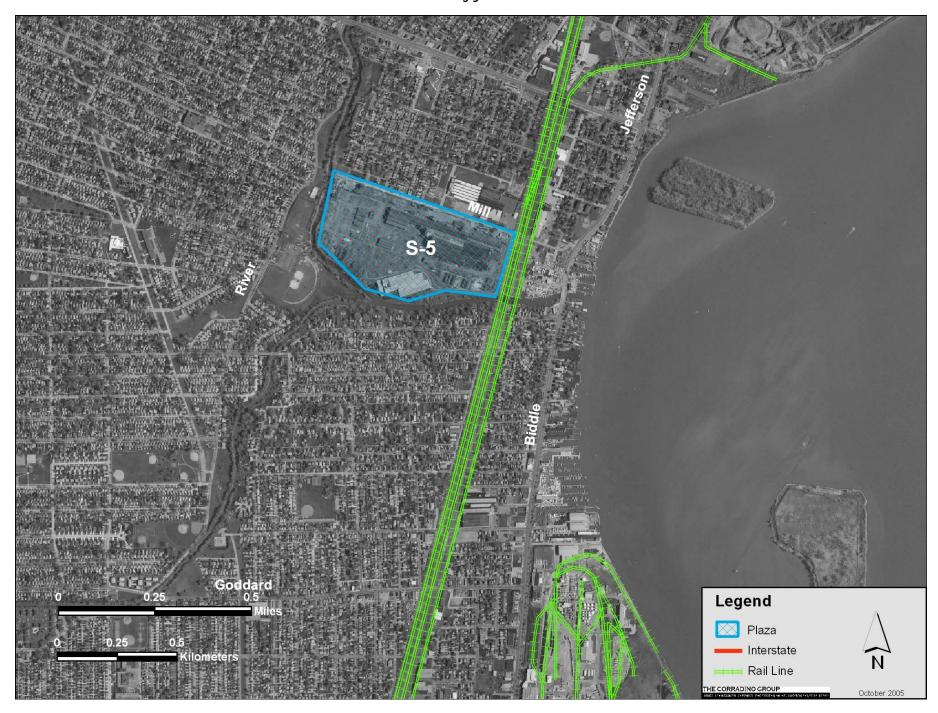






Existing Railroads S-1 through S-4

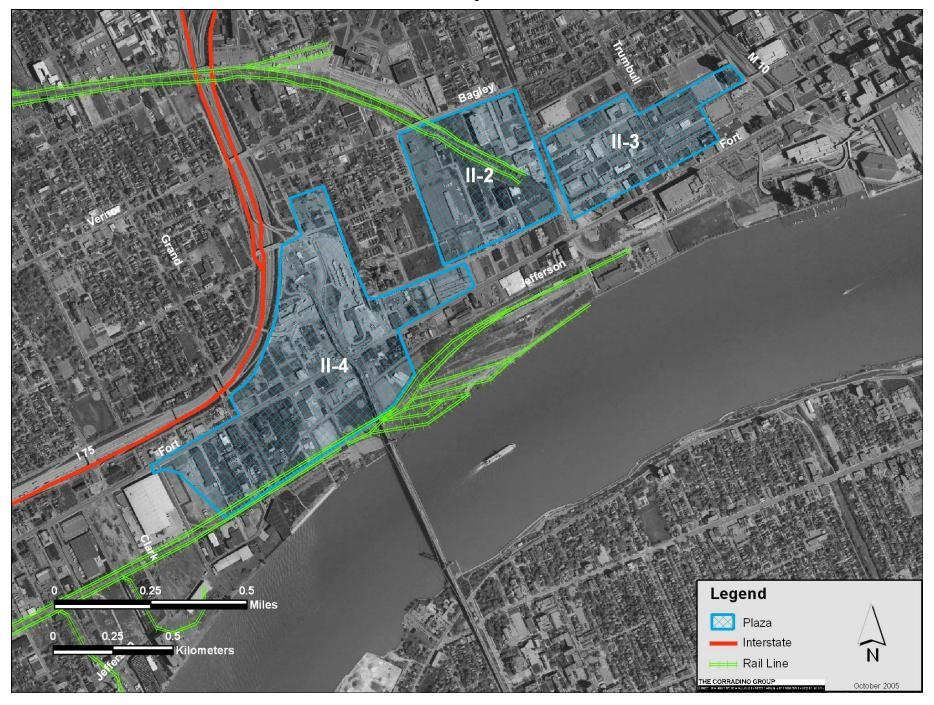




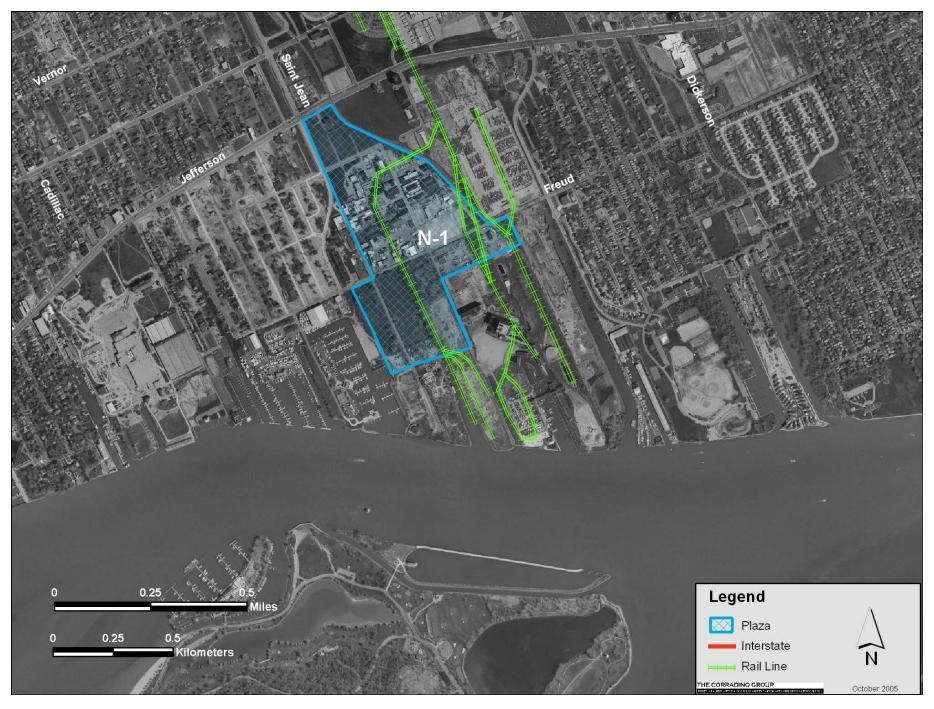
Existing Railroads C-2 through C-4

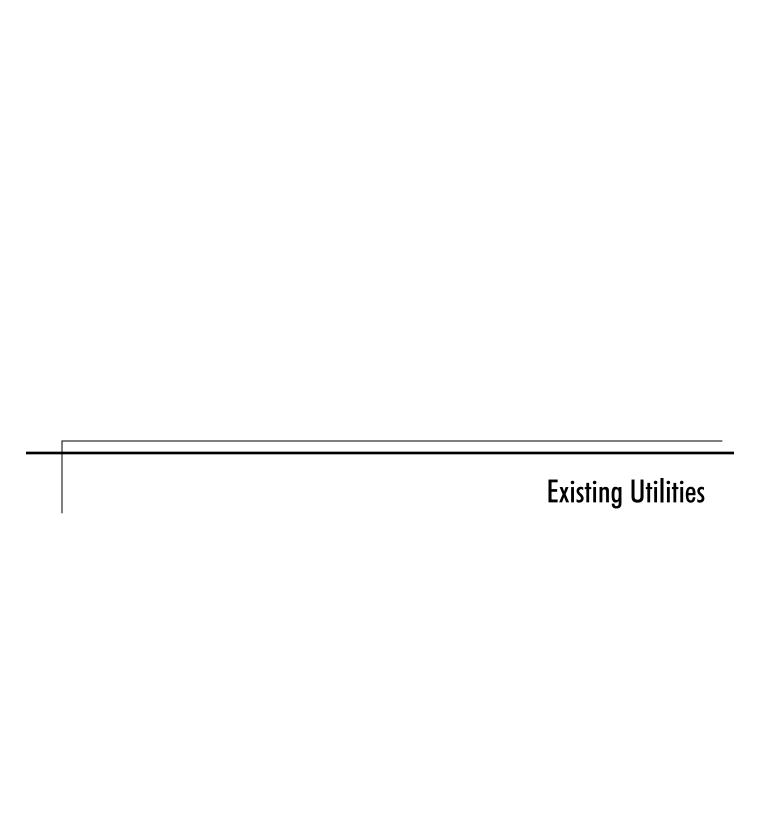


Existing Railroads II-2 through II-4

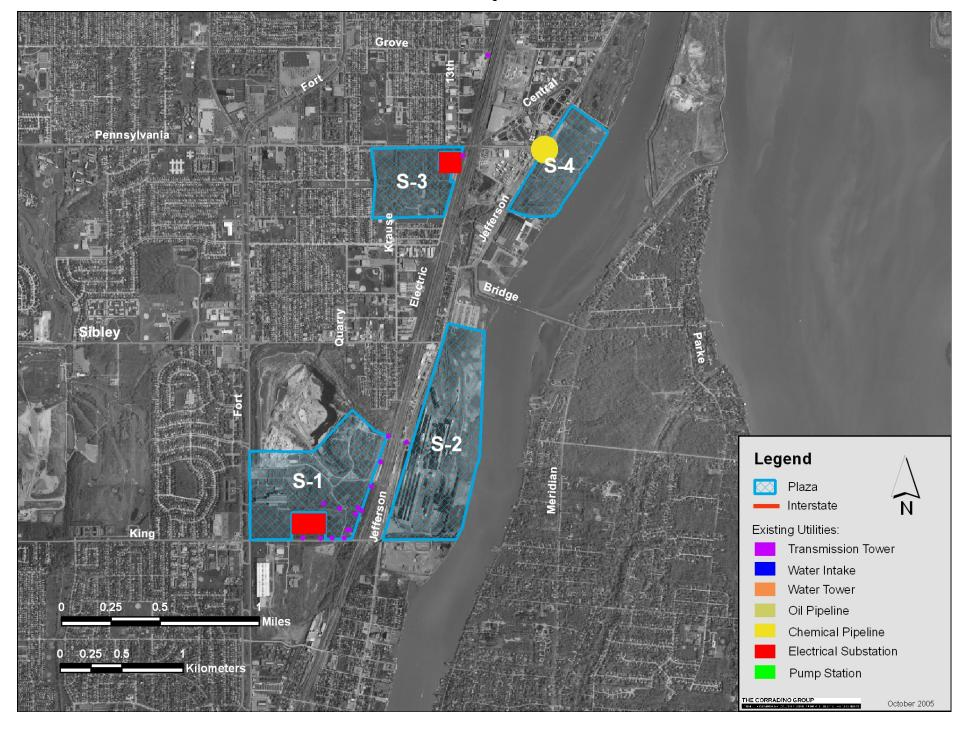


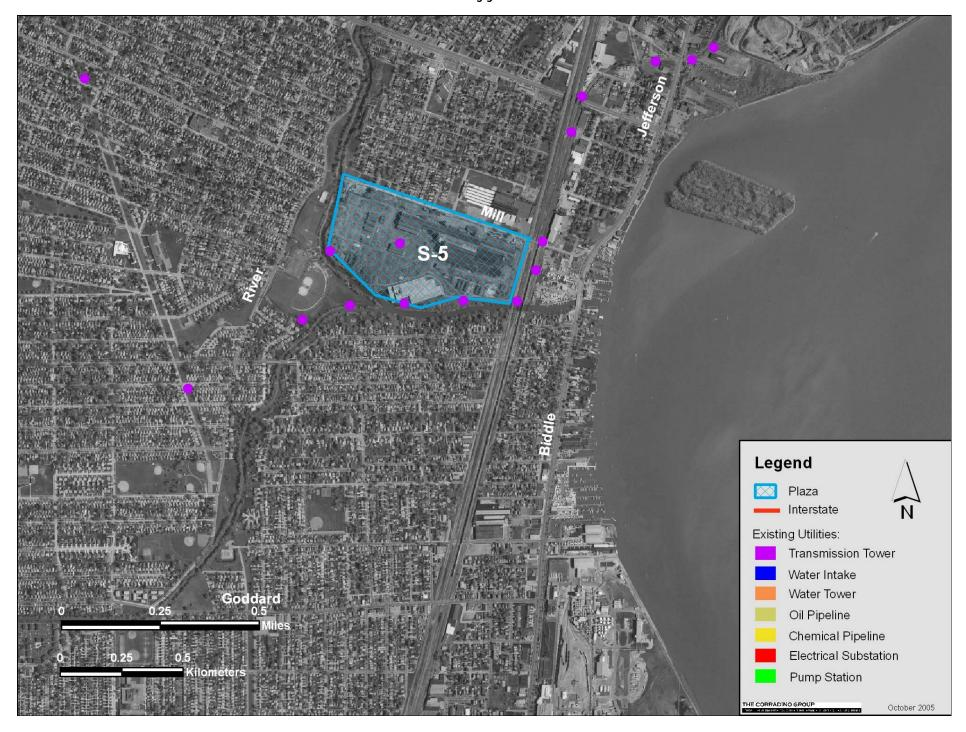
Existing Railroads N-1



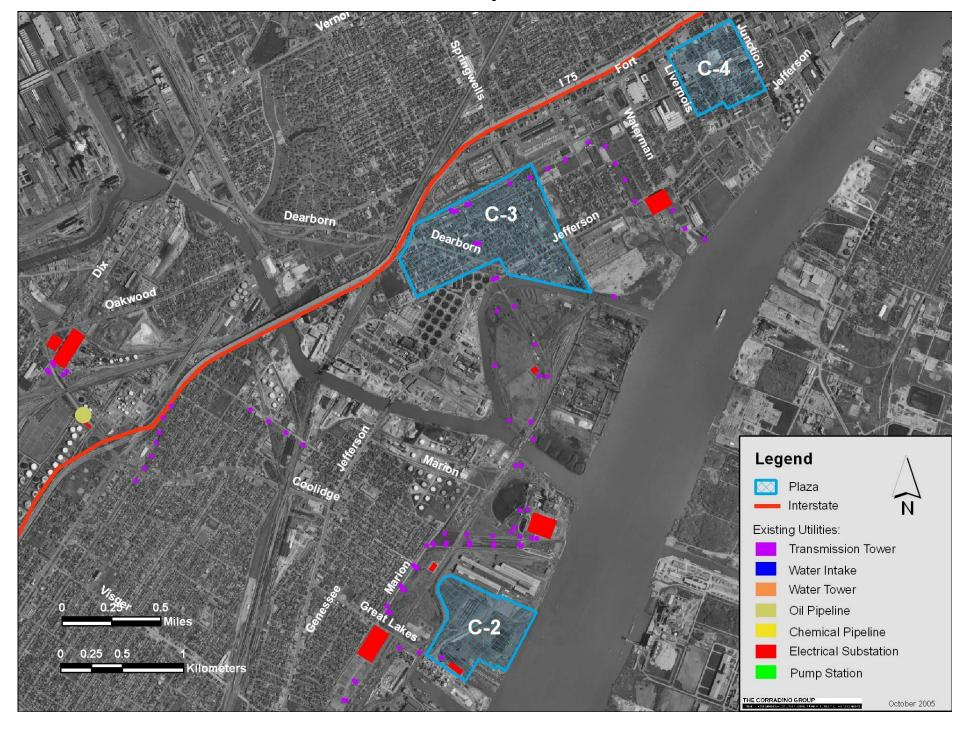


Utilities S-1 through S-4

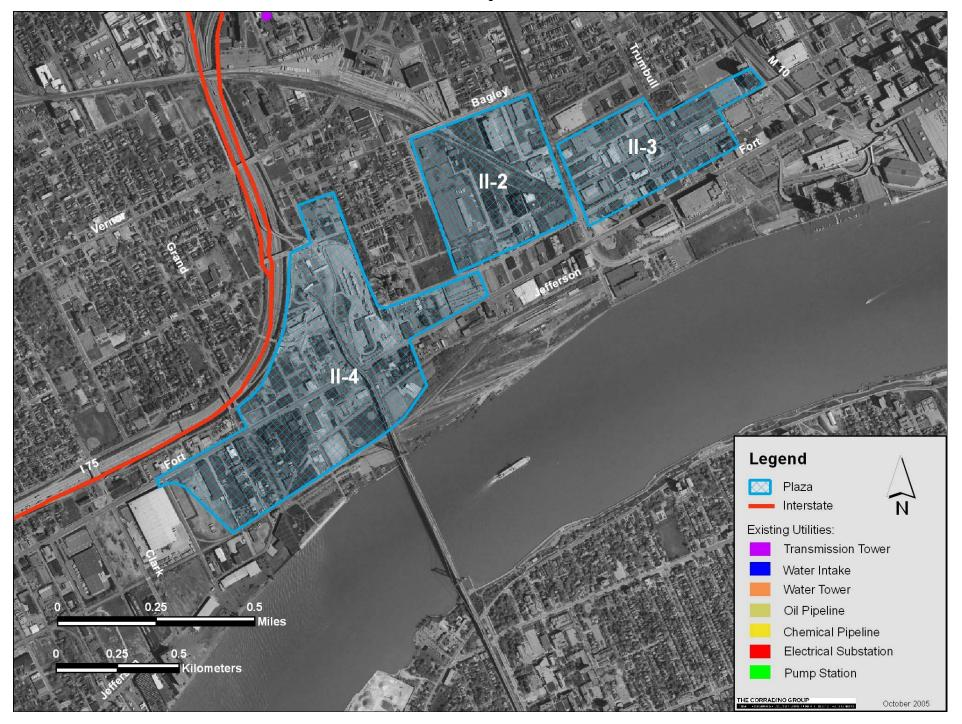


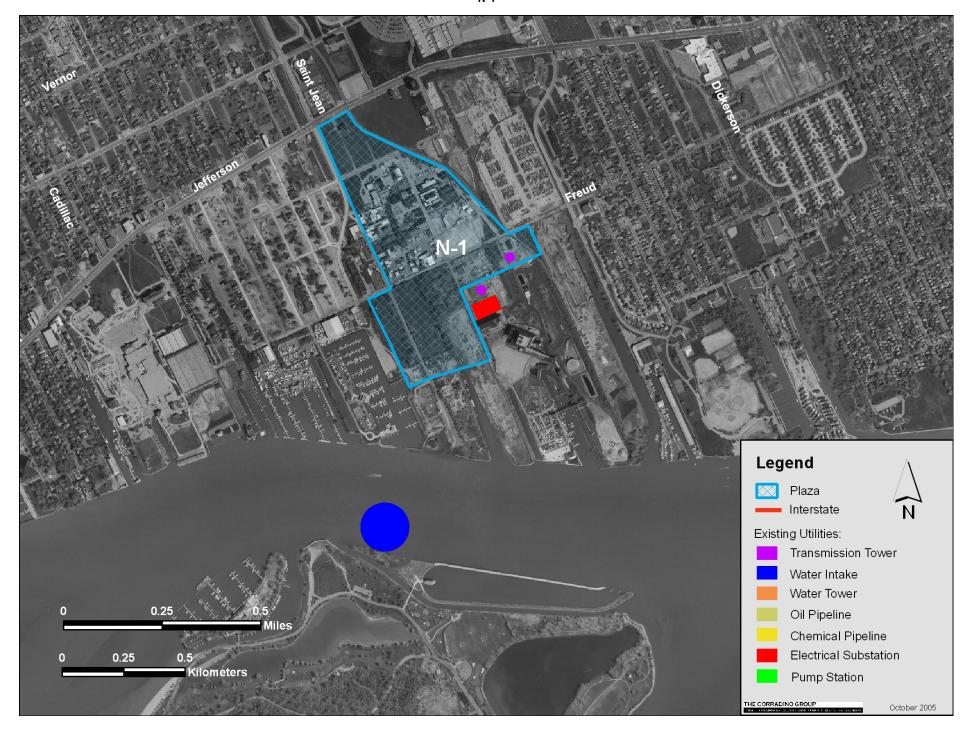


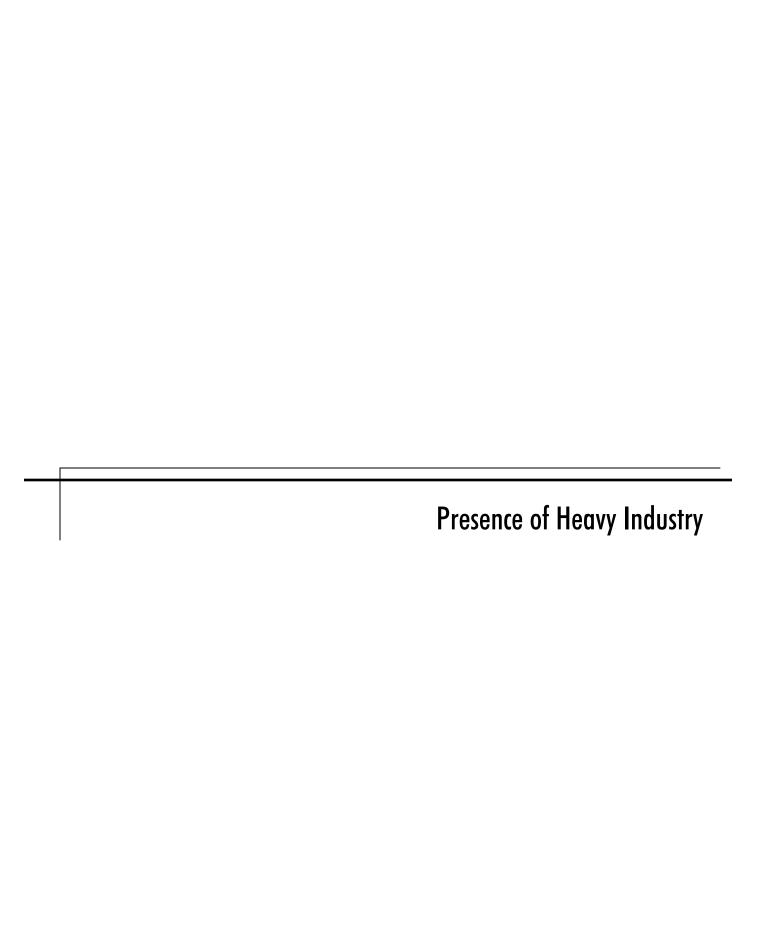
Utilities C-2 through C-4



Utilities II-2 through II-4

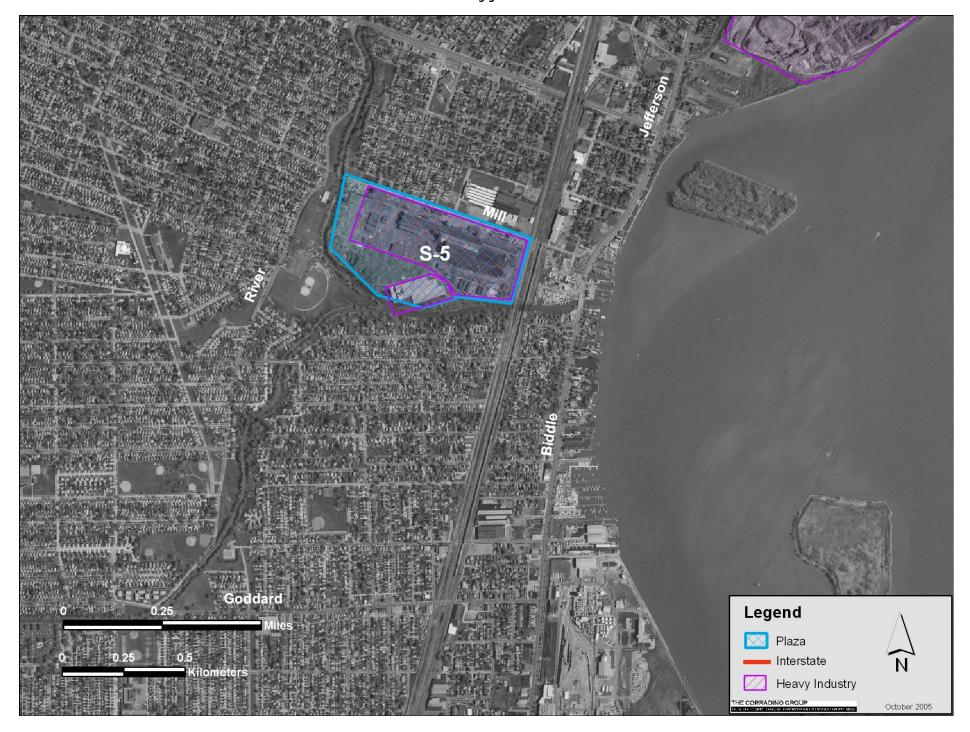






Heavy Industry S-1 through S-4

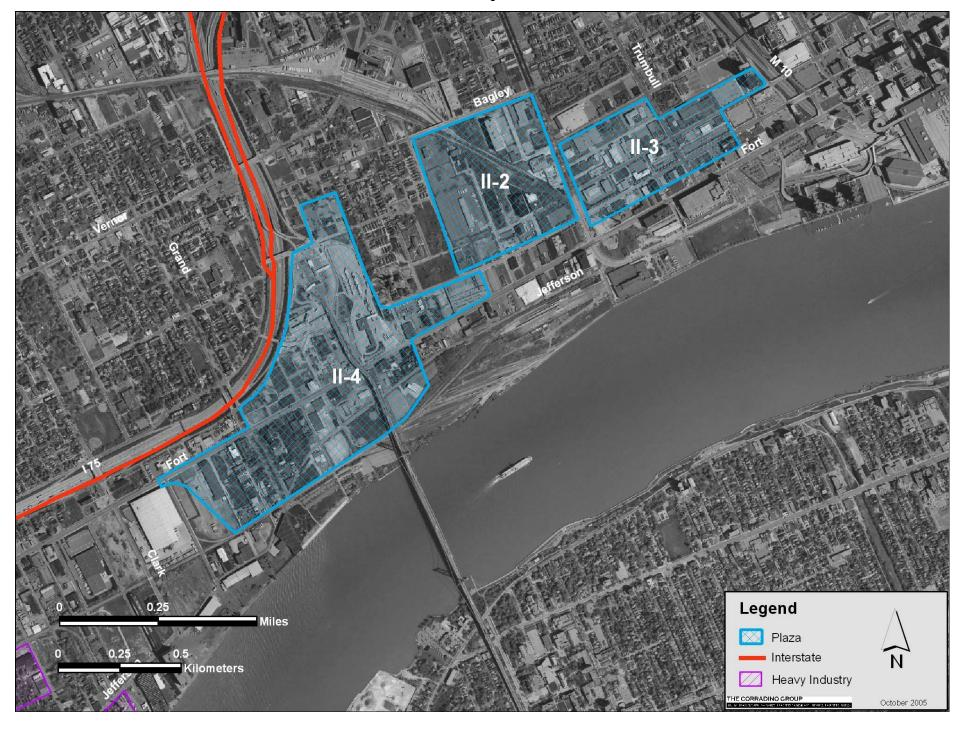


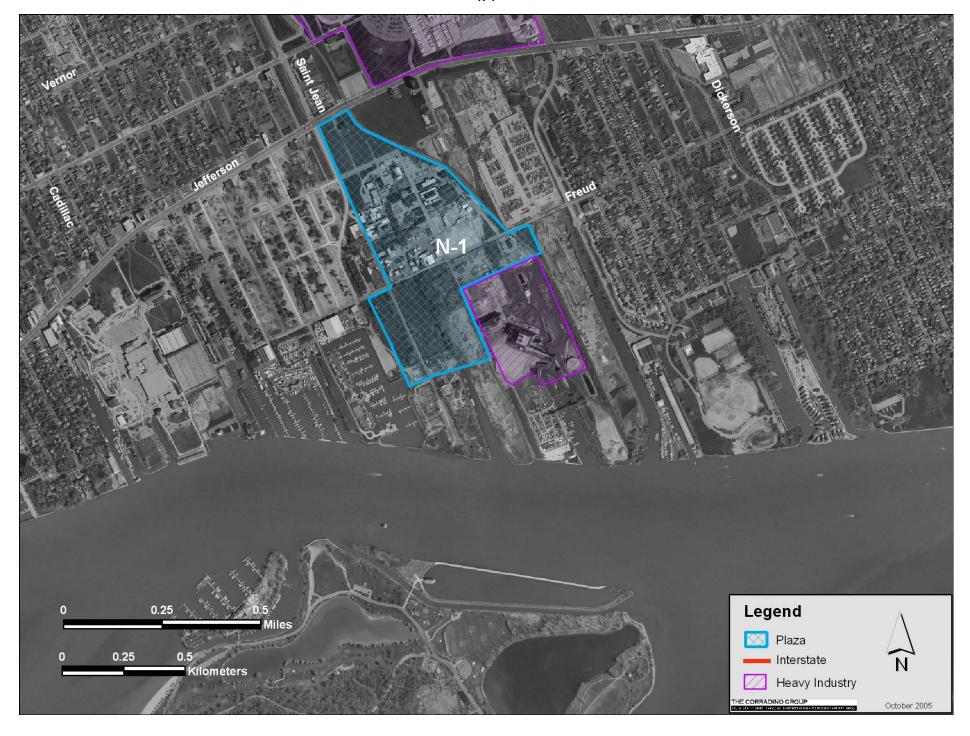



Heavy Industry C-2 through C-4



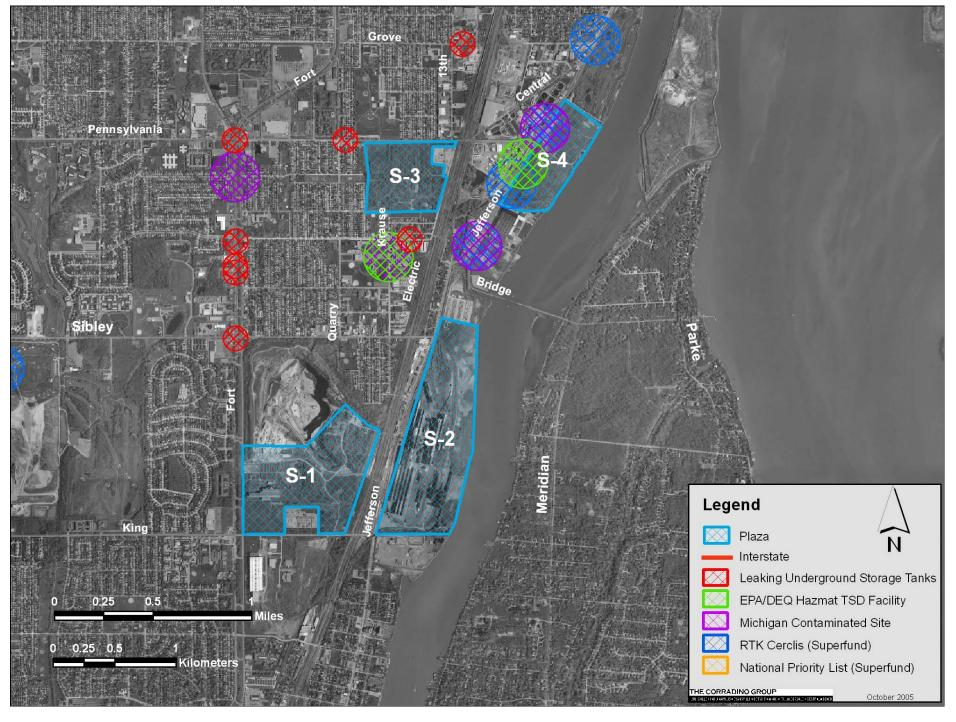
Heavy Industry II-2 through II-4

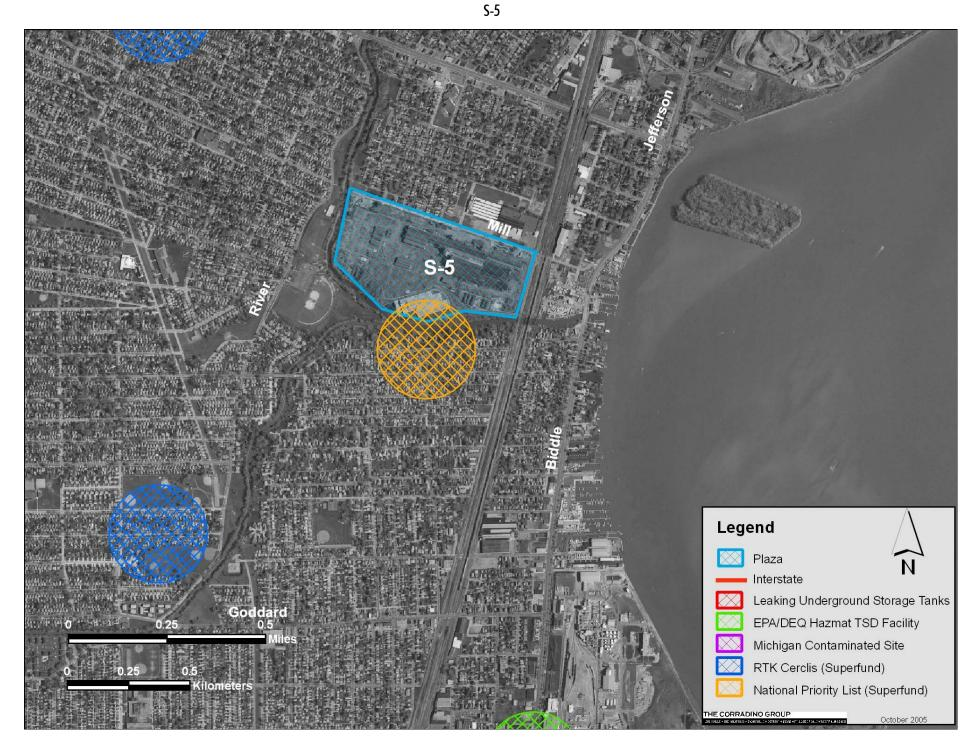




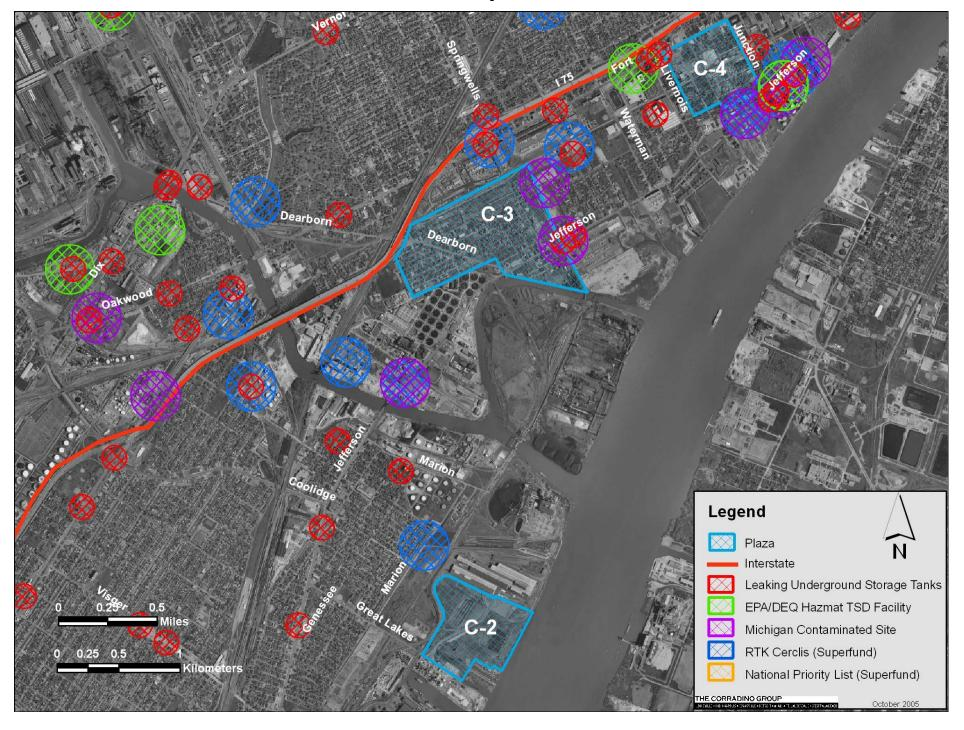


Contaminated Sites S-1 through S-4



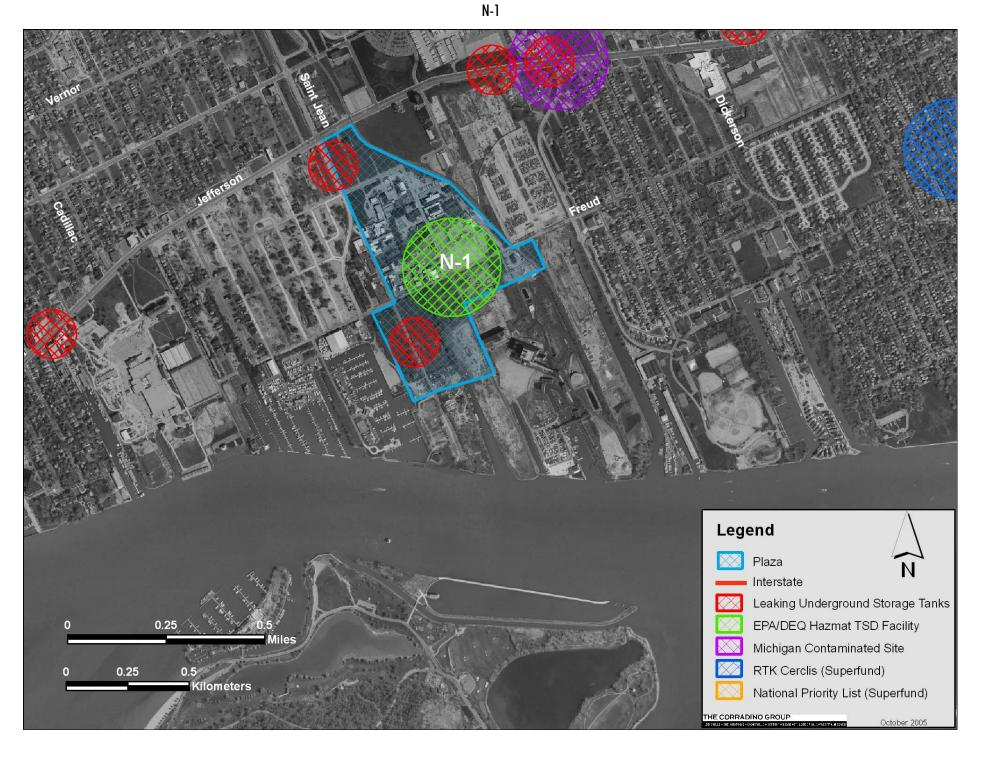



Contaminated Sites C-2 through C-4



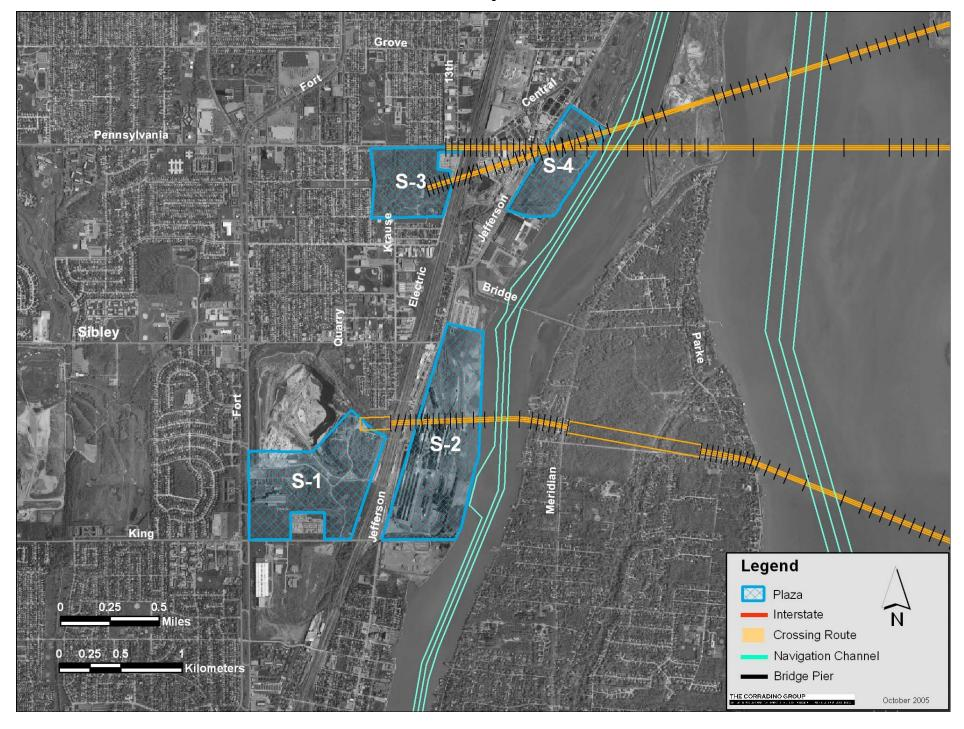
Contaminated Sites II-2 through II-4

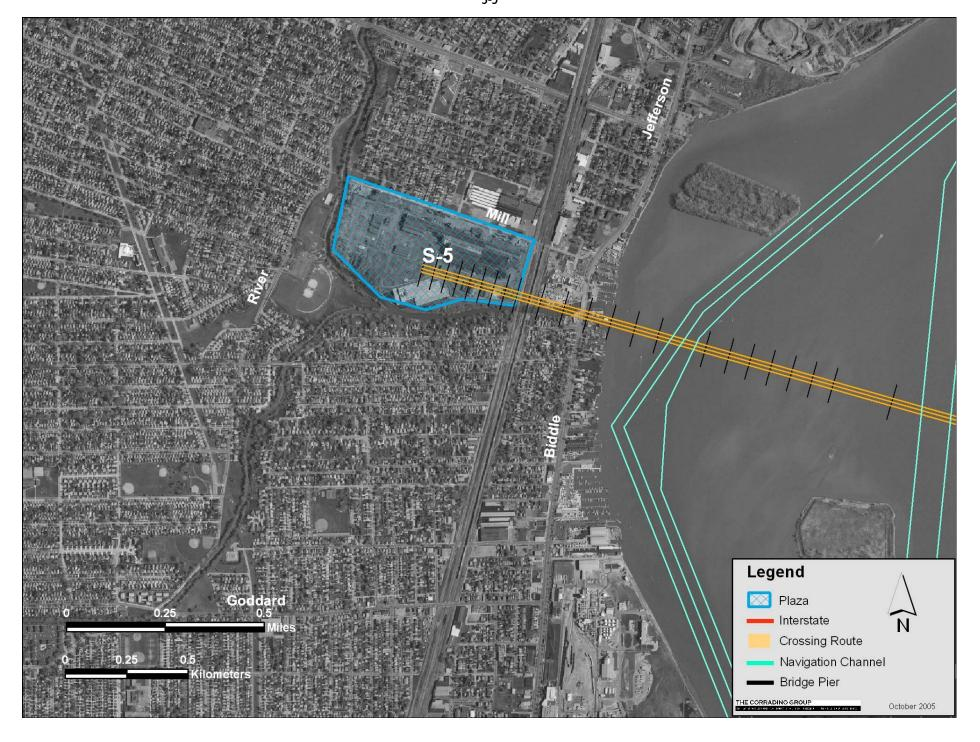




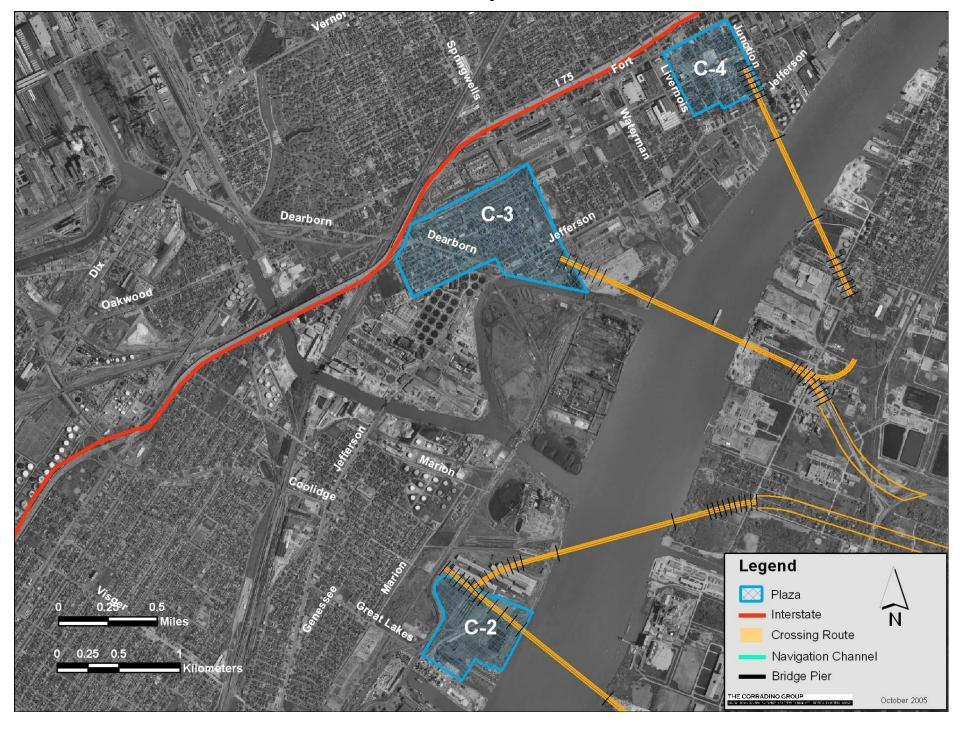


Bridge Structure and Piers S-1 through S-4





Bridge Structure and Piers C-2 through C-4



Bridge Structure and Piers II-2 through II-4



